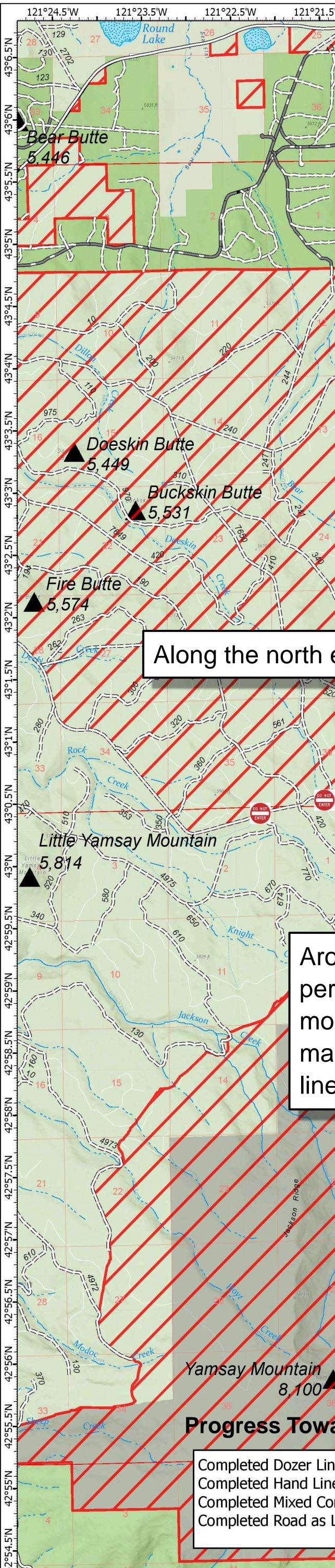


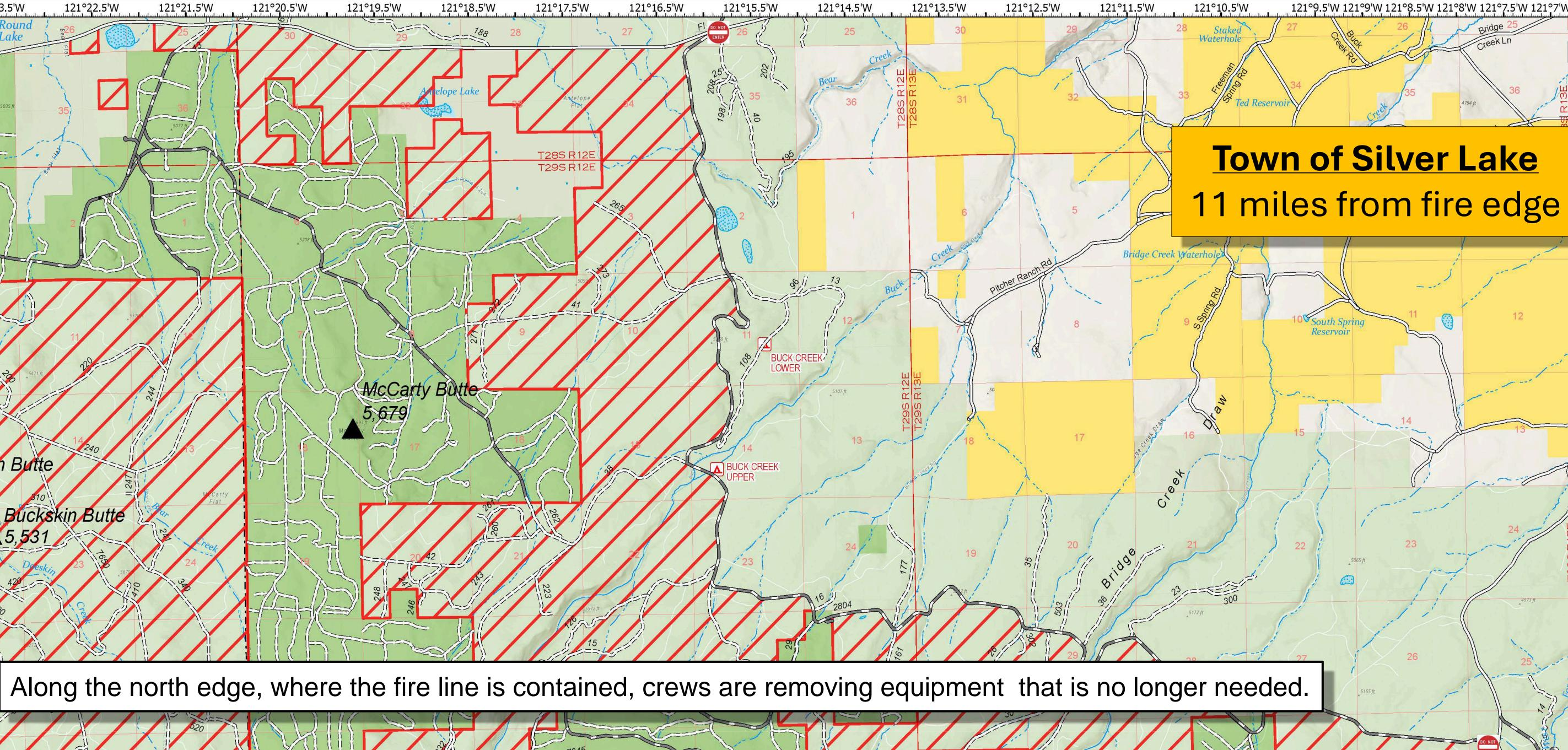
1:27,000 | NW Team 10 | 9/20/2024 0628 IR Interpretation North American 1983 Datum. LatLong Grid

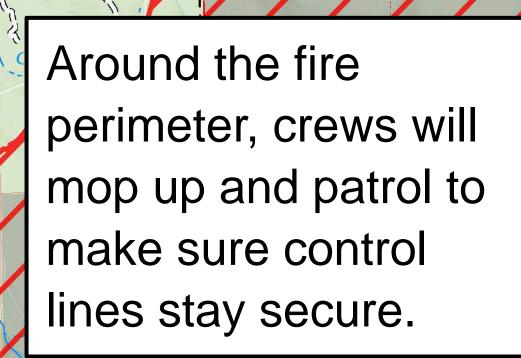
121°25'W

121°24'W

Miles







Villon Butte

Progress Toward Containment

8,100

121°22'W

121°23'W

Completed Dozer Line: 222,374 ft Completed Hand Line: 26,228 ft Completed Mixed Construction Line: 9,001 ft Completed Road as Line: 63,110 ft

121°21'W

121°20'W

121°19'W

121°18'W

121°17'W

121°16'W

121°15'W

An Unstaffed Aerial System (UAS/drone) with infrared technology will scan near containment lines to identify lingering hot spots.

Equipment operators will grade roads on the east edge of the fire including Forest Roads 3500 and 3038.

Fremont-Winema NF Road, Trail, and Area Closure/

121°14'W

121°13'W

121°12'W

9 9 606 th 121°11'W

Partin Butte

6,306

