

Tiger Fire Smoke Forecast

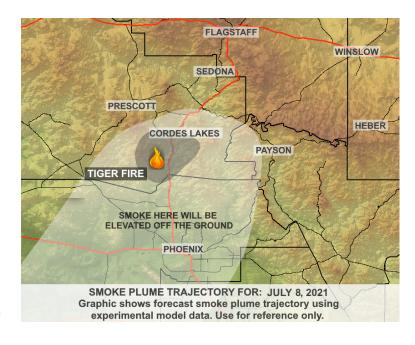
Issued: 7/8/2021 at 7:23 AM
Forecaster(s): M. Pace (ADEQ), R. Sherron (USFS)

Smoke Synopsis

Smoke today is generally forecast to rise and disperse toward the east/southeast, with light to very brief moderate smoke impacts possible to areas in/around Black Canyon City, Cordes Lakes, Mayer, and locations in the southeast portion of the Verde Valley. Smoke that lifts higher into the atmosphere is forecast to move back toward the south/southwest over the Phoenix Valley. Smoke over Phoenix is forecast to remain well elevated off the ground.

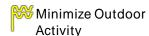
Overnight, smoke may drain into Lake Pleasant, Black Canyon City, and Corde Lakes; however, impacts are forecast to be light.

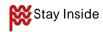
It should also be noted; there is a chance of thunderstorms this afternoon, resulting in strong gusty winds that could push smoke in any direction, resulting in brief periods of moderate smoke impacts for locations near the fire.



Actvity Meter

Stay Smoke Aware





Location	Th	Thursday		Thursday Night		Friday	
Black Canyon City	٣	Light with brief moderate smoke possible	٣	Light with brief moderate smoke possible	~	Light smoke possible	
Cordes Lakes	~	Light with brief moderate smoke possible	***	Light with brief moderate smoke possible	~	Light with brief moderate smoke possible	

Note: No matter what the forecast indicates, if you feel like you are having health effects from smoke exposure, take extra care to stay inside or safely get to an area with better air quality. Please contact your healthcare provider with specific concerns.

Addtional Information

Fire Contact: 928-925-1111

Tiger Fire InciWeb | https://inciweb.nwcg.gov/incident/7595/
ADEQ Portable Smoke Monitors | https://www.phoenixvis.net/PPMmain.aspx